ISSN No:-2456-2165

Tracking and Forecasting Land Trends

R.Sarala^{1,} S.Akshaya^{2,} P. Pandi Leelavathi^{3,} M.Atchaya^{4,} S.Swathy⁵
Department of Computer Science and Engineering
Velammal College of Engineering and Technology
Madurai, India

Abstract:- The Use of land and its spread modify investigation have been involved to avalanches, disintegration, creation of land and worldwide adjustment. This undertaking upheld the model called CA-Markov, and anticipates the deliberation examples of the use of land in the year 2025 and 2036 bolstered the effective modifications in use of land designs misuse geological faraway detecting and knowledge frameworks. The CA-Markov model coordinates merits both instrument and the Markov process examination in order to foresee use of land patterns in future and use of land modifications among the antiquity. This task bolstered Landsat five number 69 photographs from the year 1992, 2003 and the Landsat eight photographs from the year 2014, acquired a use of land arrangement plan for consistently. At that point, the hereditary change likelihood from the year 1992 to 2003 has been captured through IDRISI bundle. It bolstered the model called CA-Markov, an anticipated use of land plan for the year 2014 has gotten, and this had been substantial through specific use of land aftereffects for 2014 along a letter of letters in order list of 0.8128. At last, the use of land examples of 2025 and 2036 in District were resolved. This venture will give proposals and a premise to urban advancement among the Nation.

Keywords:- CA-Markov; use of land and land cover change; cellular automata; Remote sensing image preprocessing.

I. INTRODUCTION

The Landsat satellite isolated detecting pictures from the year 1992, 2003, 2014 region units were utilized, with a goals of 30m and track quantities of 120/41, 120/42. The expound data are appeared inside the reports like the "Land utilize standing arrangement" from social measures, "Fujian Natural Notice", "Fujian applied science Yearbook" are utilized..

The remote detecting picture evidence of 1992, 2003 were gradually labeled and it is environmentally revised. The related structural adjustments of the three pictures was directed to dispose of geometric contortion brought about through the world pivot. Because of the varieties among TM sensors, OLI sensors, the structural amendment of 2002 maintained DEM resource. At that point, the 1992 and 2014 pictures were georeferenced to the 2002 picture. The blunders were there yet one segment. At long last, bundle rectification and picture craftsmanship were directed.

Seeing the "China land Arrangement Framework" and also objective of the venture, the use of land and land changes were partitioned in 5 classes: farmland (counting area, paddy area), ground (backwoods zone), land development (counting settlements) and clear land. In light of Google Earth pictures, Backwoods The executives Stock picture and Landsat picture of various periods, instructing tests and furthermore the approval evidence of various periods was world class. Along the help of most possibility strategy, grouping is applied on those 3 pictures. exact testing was led defrauding the letter file and furthermore the general precision for the arrangement. Picture process maintained UTM WGS 1984(50N) framework. The code ENVI five.1 and ArcGIS one0.2 were utilized.

Markov Chain Investigation is normally familiar with recreate confounded procedures like use of land change. It's mainly acclimated partner degreealyse the change chance between an underlying state and a last state to work out the progress pattern between various use of land states. Markov process investigation could be an irregular procedure discrete in each state and each time. This model reproduction strategy importantly creates a use of land space move grid and also possibility move framework for anticipating use of land alteration patterns. The Model named Markov chain might spoke to an assortment of the states, $S = \{S0, S1, S2, \text{ to } Sn\}$, expect the present state is St then it modifies to state Sj at back to back strides with an opportunity indicated by progress prospects Pij. In this way, state St+1 inside the framework might be controlled by the past stage St inside the Markov chain utilize standing, t+1 is time logic. During the task, Markov chain examination has been authorized within 2 periods: the year 1992 to 2003 and the year 2003 to 2014. Therefore, the use of land space move lattice and progress chance framework was acquired.

The pace of use of land change mirrors seriousness of use of land correction inside examination space during a given period. During this task, we will in general receive one land utilize effective degree and also far reaching land utilize effective degree. Furthermore, reflection examination land model utilize effective alteration on logic of effective degree anticipated through LiuShenghe, Shu Jin was moreover acquainted with think about the varieties between these 2 powerful investigation methodologies.

ISSN No:-2456-2165

II. LITERATURE SURVEY

A. Effective change of use of land in Changhua downstream watershed based on CA-Markov model
Year: 2018

Author: XiaoM, WuJ, ChenQ, JinM, HaoXZhangY

The pace of use of land change mirrors seriousness of use of land alteration inside examination space in an exceedingly given time of time. The nature of mensuration is part into one land utilize effective degree and an extensive land utilize effective degree [64–66]. Here, tend to receive one land utilize effective degree and a thorough land utilize effective degree. Additionally, a deliberation investigation model of utilization of land effective adjustment on the logic of the effective degree arranged by Liu Shenghe and Shu Jin is moreover acclimated recognizes two assessment techniques.

B. Scanning use /cover changes in land using remote sensing and methods of GIS

Year: 2019

Author: RawatJS, KumarM

To work out the use of land/spread classification, directed classification strategy with most likelihood rule was applied inside the ERDAS Envision nine.3 Software. Most likelihood rule (MLC) is one among the preeminent popular regulated classification procedures utilized with remote detecting picture knowledge. This method depends on the opportunity that a constituent has a place with a chose category. The essential hypothesis accept that these potential outcomes square measure equivalent for all classifications which the information groups have customary distributions. To make sense of the use of land/spread classification, managed classification procedure with most likelihood rule was applied inside the ERDAS Envision nine.3 Software.Maximum likelihood rule (MLC) one among the principal elegant administered classification methodologies utilized with remote detecting picture knowledge. This method depends on the opportunity that a constituent has a place with a chose category. The key hypothesis expect that these conceivable outcomes square measure equivalent for all classifications which the information groups have conventional distributions. To make sense of the use of land/spread classification, regulated classification method with most likelihood rule was applied inside the ERDAS Envision nine.3 Programming.

C. Effectives of use of land change in a mining area Year: 2019

Author: BasommiL P, GuanQ-f, ChengD-d, SinghSK

In this paper contextual investigation, Use of land change lattice, land utilize coordinated file/degree lists was utilized to delineate the characters of the amendment. A semi organized meeting, attempt astute positioning and key witness interviews were utilized to connect the financial effect of the different LULC. By and large changes inside the scene demonstrated an ascent in clean found through 19.22%, open savannah through 16.8% though shut savannah wilted by 500th. Use of land alteration lattice indicated expanding patterns of clean ground to the

detriment of flora. The incorporated use of land file featured tidy develop regions ascending along diminishing shut flora woodlot. Mammoth homestead sizes are contracting while the greater part of the people read mining on the grounds that the principle financial action contacts the setting and in this way the decrease in vegetation. Landutilize structuring hypothesis; land-utilize planning procedure; center ground theory; urban and territorial structuring frameworks; positivism; post current/semiotic ways to deal with structuring.

D. Land-cover allocation and inquiry of changes through machine learning classifiers and multi-temporal remote sensing symbolism

Year: 2019

Author: KeshtkarH, VoigtW, AlizadehE.

In this examination found that the item based SVM classifier is the most right with A general order precision of 93.54% and a kappa estimation of 0.88. A postarrangement change recognition algorithmic program was acclimated with confirm the pattern of alteration between land-spread classes. The first significant change from 1990 to 2010 was brought about by the extension of settled territories. Moreover to digital web changes, the speed of yearly alteration for each advancement was determined to get a higher comprehension of the strategy for correction. Somewhere in the range of 1990 and 2010, a middle of 4.53% of land went to be settled every year and there was a yearly lessening of 0.81% in regular land. On the off chance that the current pattern of revision keeps, despite the activities of property advancement, strong decreases in common zones can ensure. The outcomes might be a significant gauge for land-spread chiefs inside the district to see the current situation and embrace adequate ways for the board of land-spread..

III. EXISTING AND PROPOSED SYSTEM

A. Existing system

In the Existing System, Markov Chain investigation is utilized to foresee the future change in the land design. However, identification and checking of use of land at various scales was hard.

Despite the fact that this system could give viable use of land arranging and the board, exact and state-of-the-art land spread change data for comprehension and getting to LULC changes is troublesome.

B. Proposed system

Our Proposed System, At first gathers information and does the preprocessing and the grouping.

At that point the system utilizes the strategy called CA-Markov Model to foresee the effective changes in the use of land and land spread later on and gives the measurable report alongside graphical portrayal. It can recreate various land spreads and complex examples.

ISSN No:-2456-2165

IV. DETAILED DESCRIPTION OF TECHNOLOGY

A. An Introduction to Python

Python would perhaps even be a general taken, interactive, object-oriented, and application-oriented language.

It has a sentence structure that empowers developers to explicit concept of minimum lines of code would potentially even is used in accent like C or Java. It privides builds to change clear coding on each almost no or no and monstrous scopes. Python mediators unit of action out there for the operational groundworks. CPython, the allusion execution of Python, is an accessible bundle also consolidates a structure based leading model, doing about the entirety of its diversity use. CPython is inspect through non-benefit Python bundle Establishment. It picks a powerful kind framework and programmed memory the board.

B. DJANGO

Django might be an elevated level Python net system that supports quick turn of events and spotless, down to earth style. It is structured via prepared designers, it deals with rich of the difficulty of net turn of events, accordingly you'll focus on composing your application while not rehashing an already solved problem. Django underlines reusability and "pluggability" of parts, quick turn of events, and in this manner the guideline of not rehashing yourself. Django furthermore gives A nonobligatory body produce, read, refresh and erase interface that is created powerfully through self-thought and composed by means of administrator models.

C. Introduction To MYSOL

MySQL might be a solid SQL information server created and kept up by T.c.X DataKonsultAB of Stockholm, Sweden.MySQL has up to get one in all the

preeminent standard information servers inside the world, this quality due halfway to the server's speed, strength, and adaptable permitting approach. MySQL is in this manner standard among PHP clients that help for the dB server is precisely built. The work mysql_connect() is utilized to decide partner degree beginning reference to the MySQL server. When a triumphant association is built up, a data dwelling on its server is assigned.

V. SYSTEM SPECIFICATION

A. Hardware Configuration:

The below Hardware Specifications were used in both Server and Client machines when developing.

Processor : Intel(R) Core(TM) i3

Processor Speed: 3.06 GHz
RAM: 2 GB
Hard Disk Drive: 250 GB
Floppy Disk Drive: Sony
Monitor: "17" inches
Keyboard: TVS Gold
Mouse: Logitech

B. Software Configuration:

The below Software Specifications were used in both Server and Client machines when developing.

SERVER

Operating System : Windows 7 Technology Used : Python Database : My-Sql

Database Connectivity : Native Connectivity

Web Server : Apache

Browser : Internet Explorer 6.0

CLIENT

Operating System : Windows 7

Browser : Internet Explorer 6.0

VI. DATA FLOW AND DATABASE DESIGN

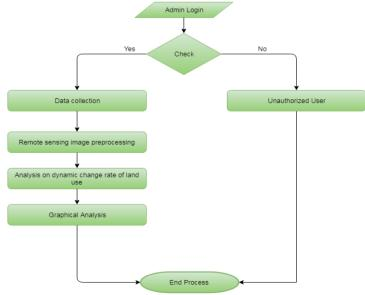


Fig 1:- Data Flow Diagram

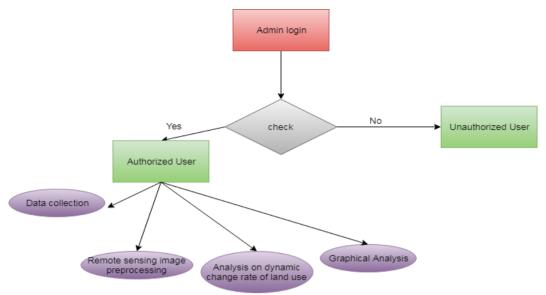


Fig 2:- Database Design

VII. MODULES

A. Collection of data:

The Landsat satellite remote detecting pictures from the year 1992, 2003 ,2014 are utilized, along goals of 30 m and record quantities of 120/41, 120/42

B. Remote sensing image preprocessing and efficiency authentication:

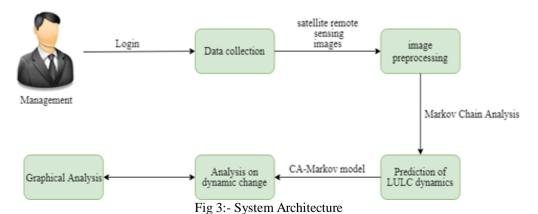
The detecting of remote picture evidence of 1992, 2003 & also 2014 were gradually tag & environmentally revised. The related geometrical amendments of 3 pictures has led to dispose of geometric bending brought about by the locator

C. Anticipation of future LULC effectiveness:

The Markov Chain Investigation is frequently wont to reproduce convoluted procedures like use of land change. It basically needs to contemplate the change possibility among AN underlying case and a last state to see progress pattern between totally unique use of land states.

VIII. ARCHITECTURE

A system engineering or system design is the computational deals that indicates the design as well as handling of a system. A Structure depiction is typical imitation of a system, composed to backing consider about the primary properties of the system. It classifies the building squares & gives an structure from where the items can be secured, and also frameworks created, is included to execute the general system.



IX. RESULTS

➤ The timberland inclusion pace of Region was immense, woods regions in 1992, 2003 and 2014 was 2012.78, 2020.76 and 977.88 km,respectively

Development land expanded from 1992 to multi step through step. Water, clear land and continent space modifies was firmly connected with individual exercises.

> In the impact of individual exercises, the use of land modifies in the Area from the year 1992 to 2014 were self-evident.

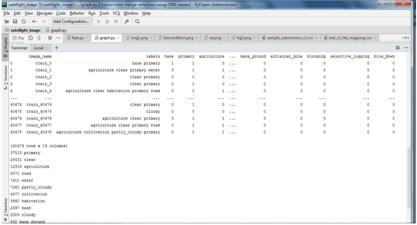


Fig 4:- Analysis Report

- ➤ In 1992±2003, sand drilling hardware has been worked in Jinxi Waterway, also lot of the dregs were saved in the stream store, with the goal that describes water territory has radically decreased. In 2003±2014, stream sand drilling instrumentality has diminished extensively, also in this way the stream was cleared, that the progressive reclamation of the water space.
- > The strong ground space is enormous in size, however the changed space is huge, and in this manner the extent is close to nothing. Changes inside the strong ground space are fundamentally connected with timber assembling and solid development.
- ➤ In 2025 and 2036, the universe of strong ground decreased definitely.

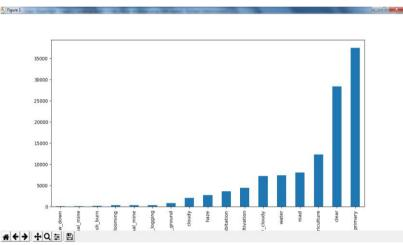


Fig 5:- Graph Output

X. CONCLUSION AND FUTURE WORKS

The Current project concludes , Landsat5 and Landsat8 OLI picture information was acquainted with secure use of land plans for 1992, 2003 also 2014. The use of land structure of the examination space has been recreated & expected to help the model called CA-Markov Model.

There have been a few challenges in information obtaining because of the position of the investigation space and accordingly the setting of the appropriateness information set had some impact on.

Along these lines, through the standard of the PC document and in this manner the context of associated criterion, the precision of normal LULC circumstances are regularly amplified.

REFERENCES

- [1]. Han H, Yang C, Song J. Scenario Simulation and the Prediction of Use of land and Land Cover Change in Beijing, China. Sustainability-Basel. 2015; 7(4):4260–79.
- [2]. Rawat JS, Kumar M. Monitoring use of land/cover change using remote sensing and GIS techniques: A case study of Hawalbagh block, district Almora, Uttarakhand, India. The Egyptian Journal of Remote Sensing and Space Science. 2015; 18(1):77–84
- [3]. McConnell WJ. Land Change: The Merger of Land Cover and Use of land Effectives A2—Wright, James D. International Encyclopedia of the Social & Behavioral Sciences (Second Edition). Oxford: Elsevier; 2015. p. 220–3

- [4]. Mohan, S., & Reddy, S. (2014). Chronic diseases in India: Burden and implication. Swiss Re, Centre for Global Dialogue.Lu D, Mausel P, Brondizio E, Moran E. Change detection techniques. Int J Remote Sens. 2004; 25 (12):2365–401.
- [5]. Reis S. Analyzing Use of land/Land Cover Changes Using Remote Sensing and GIS in Rize, North-East Turkey. Sensors. 2008; 8(10):6188–202.
- [6]. Pervez W, Uddin V, Khan SA, Khan JA. Satellite-based use of land mapping: comparative analysis of Landsat-8, Advanced Land Imager, and big data Hyperion imagery. J Appl Remote Sens. 2016; 10.
- [7]. Srivastava PK, Singh SK, Gupta M, Thakur JK, Mukherjee S. Modeling Impact of Use of land Change Trajectories on Groundwater Quality Using Remote Sensing and GIS. Environ Eng Manag J. 2013; 12 (12):2343–55. Monitoring and predicting use of land and land cover changes in the Jiangle hills of China
- [8]. Pradhan B,Lee S,Mansor S,Buchroithner M,Jamaluddin N,Khujaimah Z. Utilization of optical remote sensing data and geographic information system tools for regional landslide hazard analysis by using binomial logistic regression model. J Appl Remote Sens. 2008; 2
- [9]. Hua AK. Use of land Land Cover Changes in Detection of Water Quality: A Study Based on Remote Sensing and Multivariate Statistics. Journal of environmental and public health. 2017; 2017:7515130-.
- [10]. Olokeogun OS, Iyiola K, Iyiola OF. Application of remote sensing and GIS in use of land/land cover map- ping and change detection in Shasha forest reserve, Nigeria. ISPRS—Int Arch Photogramm. 2014; XL- 8(8):613–6.